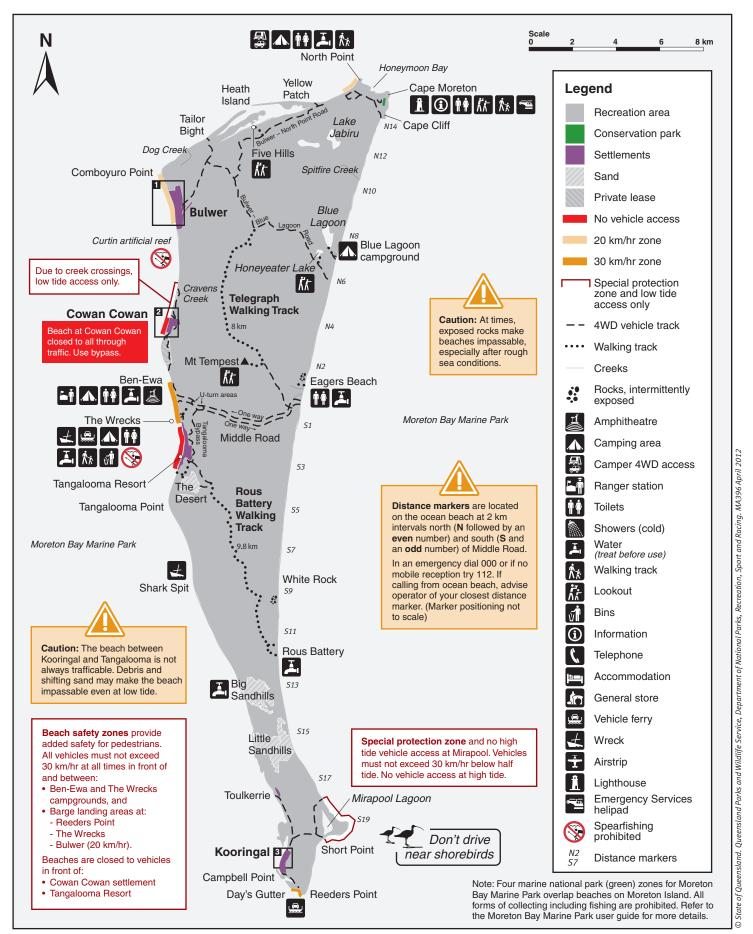
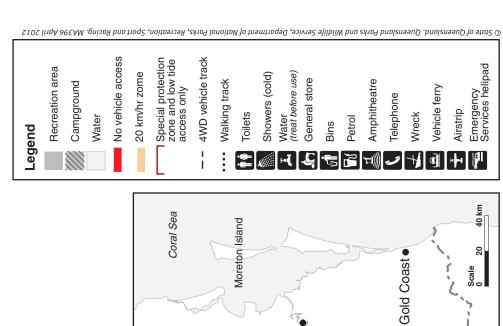
## Moreton Island National Park and Recreation Area

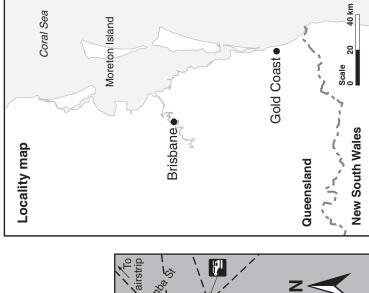


For a more detailed map of the roads, walking tracks and highlights to see, purchase the Sunmap Tourist Map for Moreton Island. Available from barge operators, selected outdoor stores and the Department of National Parks, Recreation, Sport and Racing at www.nprsr.qld.gov.au or (07) 3896 3216. Topographic maps (1:25,000) for the island are Moreton 9543-11, Mount Tempest 9543-12 and Kooringal 9543-21.





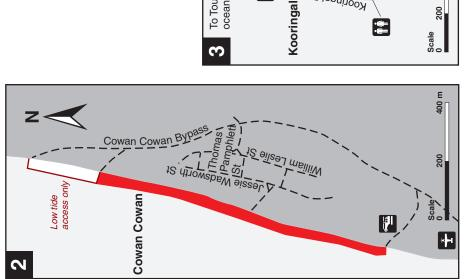




Kooringal Esp

200

Scale 0



Locality map and inset maps 1, 2 and 3

To Toulkerrie and ocean beach

